

VOLUME 70 • NO. 8 AUGUST 2018

### General Meeting

Thursday, September 20, 2018 Effie Yeaw Nature Center Assembly Room, 7pm

Nature-Alive on the American River Susan Maxwell Skinner

Susan "eagle woman" Maxwell Skinner is a Sacramento photojournalist. Her photography and written observations of bald eagles on the American River have been in the news for several years. She also has a huge international follow-



Hummingbird Family Susan Maxwell SKinner

ing at American
River Nature Blog
on Facebook.
Susan also writes
for Arden and
Carmichael community newspapers and sings in
the John Skinner
Band. Her interests
include most of
nature's creatures
and the photojour-

nalist has a particular love for recording family interactions between many species of birds—large and small! For her presentation, Susan will share her pictures and experiences with nature on the American River. Check out Susan's blog at www.facebook.com/Susan-Maxwell-Skinner-1543823865927571/

Sacramento Audubon meetings are held the third Thursday of the month at the Effie Yeaw Nature Center Assembly Room in Carmichael. The public is welcome. Visit our website www. sacramentoaudubon.org and click on Society Info/Meetings, for further information, including a map and directions. To keep up with current happenings follow us on Facebook at facebook. com/Sacramento Audubon.

Anthony Asay, Program Chair

### Monterey Bay Coastal Field and Pelagic Trips

## SAVE THESE DATES SATURDAY AND SUNDAY, OCTOBER 6-7

Join Sacramento Audubon Society for the annual Monterey Bay coastal and pelagic weekend! Note: this year the coastal field trip will be on Saturday, October 6, and the pelagic trip will be on Sunday, October 7.

For those arriving early in Monterey for the weekend, on Saturday, October 6, we will visit coastal habitats on the Monterey peninsula that may yield many migratory and vagrant surprises.

Monterey Bay is perhaps one of the most accessible and productive areas to learn about and enjoy pelagic birds and marine mammals. Normally protected from heavy sea swells, yet geographically situated to capture an amazing diversity of ocean-going birds, Monterey Bay and the surrounding area is an exceptional place for birding. On Sunday's pelagic trip, we'll look for shearwaters, albatrosses and other pelagic birds as well as marine mammals. Experts will be on board to spot and identify the pelagic birds and other wildlife we encounter.

The boat will depart Fisherman's Wharf promptly at 7:30am and return about 3:30pm. The boat trip is limited to 25 participants to ensure everyone has plenty of room, so send your reservation form and check early to reserve your spot. Reservations are not confirmed until payment is received. This trip fills up quickly! You do not need to be a Sacramento Audubon Society member to participate.

Your space will be confirmed by email after the reservation form and your check is received. Please use the reservation form provided on page 6. Contact Linda Pittman, pittmanl@frontiernet.net, (email preferred) or phone 916-715-1876 for further information.



Pink-footed Shearwater
From 2009 Monterey
Pelagic Trip
Photo: Daniel Lee Brown

### Field Trip Findings

**Mather Lake** (7/8) — Leader Wayne Blunk reported: "Despite the forecast for hot weather 15 souls gathered for birding and identified 44 species. Best bird seen by several was a Barn Owl and near the end a possible Blue-gray Gnatcatcher."

Loney Meadow (7/7) — Leader Scott Hoppe reported: "A great group of 12 participants hiked around (and beyond) this beautiful mountain meadow. While a bit slow for this location compared to other trips here, birding wise, everyone had a great time. And the trip produced a couple of lifers for some in the group. Highlights included great views of a male MacGillivray's Warbler perched in the open, a Red-breasted Sapsucker that stayed in one spot for seemingly an endless time and an adult Spotted Sandpiper with a still downy fledgling. We always stop at the Sierra Discovery Trail (a mitigation site for PG&E) on the way in and, often on the way out. This time, we walked the short interpretive loop trail on the way out. Highlights were great views of an adult male Lazuli Bunting and American Dipper."

Ice House Rd, Crystal Basin (7/6) -Leader Linda Pittman, substituting for Mark Sawyer reported: "A total of 13 participants started up the Ice House Road under cloudy skies and birded a few locations before heading over to Wright's Lake. While the overall number of species was lower than expected (35), many local breeders and young were observed. At Big Hill Lookout, recently fledged Greentailed Towhees were active and being fed by adults. At Wright's Lake, Jane Van Kessel found a Warbling Vireo on a nest. We also saw Brown Creepers going in and out of a nest under bark and several streaky juvenile Yellow-rumped Warblers. Both Williamson's Sapsuckers and Redbreasted Sapsuckers were seen near the marsh. Wildflowers were abundant throughout the area."

**Del Paso Regional Park** (7/1) — Leader Maureen Geiger reported: "On this hot morning, 5 of us walked through the mostly shady east end of Del Paso Regional Park and enjoyed 30+species including Western Bluebirds feeding young, 3 species of woodpeckers, and magpies near several of their very large, round nests. The shade was much appreciated."

**Nighthawks at Sunset** (6/30) — Leader Dan Brown reported: "17 of us enjoyed an afternoon and evening escap-

ing the valley heat up in Placer and Nevada Counties. The birding started at about 3pm with a drumming Pileated Woodpecker and ended around 9 pm with numerous Common Nighthawks soaring above as the stars began to appear. In between, we tallied 36 species of birds and 5 species of Dragonflies. Bird highlights were of course the Pileated Woodpecker and the Nighthawk but also very good looks at Western Tanagers, Fox Sparrows, Green-tailed Towhees and a singing MacGillivray's Warbler. Thanks to Linda Brown for gaining us access to the private campground lake in the area."

Granite Springs/Crystal Basin (6/26) — Leaders Ann Burris and Tim Fitzer reported: "Sixteen people joined us for a beautiful day in the Sierra. We spent time birding Granite Spring Road and the Ice House Road Aspen grove where we saw a Calliope Hummingbird. Highlights were: Lewis's Woodpecker, Red-breasted Sapsucker, Pygmy Nuthatch, Olive-sided Flycatcher, Lazuli Bunting, MacGillivray's

and Yellow Warblers, Green-tailed Towhee, Western Tanager and Cassin's and Purple Finch. We finished with 53 species for the day."

River Bend Park (6/24) — Leader Dan Brown reported: "6 of us had a nice walk along the river this morning before the heat kicked in. We spotted 37 species, the highlights being: a pair of Ash-throated Flycatchers, a female Common Merganser with 6 fledglings and several

Western Bluebirds including one nesting!"

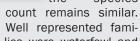
Indian Grinding Rocks SP (6/23) — Leader Cliff Hawley reported: "6 participants joined me for a great morning of birding. Best bird highlights were great views of Pacific Wren, lots of Black-headed Grosbeaks, and birds of many species carrying food or being followed by recently fledged young. Non-avian highlight was a snowberry clearwing moth hovering like a hummingbird among a large patch of showy milkweed. We ended by wrapping up early to beat the heat. We found 34 species on our lap around the park."

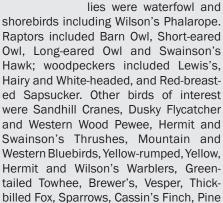
**Estates Drive** (6/19) — Leader Craig DeMartini reported: "Eleven of us stayed

in the shade for most of our hike along the river and finished before the heat of the day. Twenty Rough-winged Swallows gorged on a swarm of flying insects, while we speculated on the meaning of their Greek and Latin species names ("scraper wing" and "saw feather"). An intrepid pair of nesting House Sparrows surprised us, being so far from a McDonald's. The highlight of the walk came when we heard a repeated call nearby, similar to a Northern Flicker. But something was different; the volume was wimpy! After a search, we discovered a juvenile Flicker poking it's head out of a cavity nest. We got long views of the youngster in the scope, waiting for its parents. In all, we saw 37 avian species in 3 hours during our 1.5 mile walk."

Sierra Valley/Yuba Pass (6/16-17) — Leader Gary Fregien reported: "On Saturday we were joined by new birders; one from Paris and one from Amsterdam. On Sunday a couple from New York City joined in. Yuba Pass on Sunday was

marked by lightning and periods of heavy rain that lasted until about 6:30am. By 7am the rain ended and the remainder of the day was mostly rain free. Overall. the numbers of birds have steadily declined in the 17+ years I've birded these areas, though the species





Findings continued on page 5



Short-eared Owl Linda Pittman

Page 2 AUGUST 2018

# Field Trips

#### **Field Trip Information**

For questions regarding the trip or to check the status of the trip in case of unfavorable weather conditions, please call the trip leader first. If he or she cannot be reached, for trips through August 11, contact the scheduler Craig DeMartini, cloudwalk7@icloud.com, 916-599-3300. For trips from August 12 through September 11, contact the scheduler Scott Hoppe, shoppe01@surewest.net, 916 835 8471.



Tern species
Daniel Kilby

Due to insurance requirements, Sacramento Audubon leaders are not allowed to organize ridesharing/carpools. Participants are, however, encouraged to voluntarily share rides. Any carpool arrangements are private agreements between the driver and the passengers. Drivers must carry adequate insurance coverage. Please be courteous and share gas expenses with the driver. FRS radios can be helpful on all trips. Starting times are the actual time the trip leaves the meeting tplace. Try to arrive early, especially if you want driving directions or plan to carpool. Groups must make prior arrangements with the trip leader. In case of INCLEMENT WEATHER contact the trip leader for trip status.

NOTE: We are now listing depart imes for our field trips. It is up to you to arrive at the meeting place in plenty of time to arrange for your ON TIME departure. Thank you!

#### Saturday, August 4, 7:30am Mather Lake Leader: Wayne Blunk, 916-206-3767 wayne.blunk@gmail.com

Mather Lake and the surrounding grasslands host a variety of birds and it's one of Wayne's favorite birding spots. Join him to explore the area on this morning trip. This is a good trip for beginners and enjoyable for all. Bring water and insect repellent. Meet in the parking lot of Mather Regional Park; from Highway 50 go south on Zinfandel, Exit #17, about 2-1/2 miles. After crossing Douglas Blvd, take the first left into the park area. A Sac County Park Pass or \$5 entry fee is required for all vehicles.

#### Sunday, August 5, 7am-11:30am SRWTP Bufferlands Leader: Chris Conard, 916-203-1610 conardc@gmail.com

The Bufferlands are 2,500 acres surrounding the wastewater treatment plant between Sacramento and Elk Grove and not typically open to the public. Habitats include riparian forest, seasonal wetlands, grasslands, wildlife-friendly agricultural lands, and many habitat restoration sites. This is a good time for early songbird migrants, lingering breeders, and peak shorebird migration. Be prepared for 3 miles of easy walking. New directions: Take I-5 south from Sacramento and exit at Laguna Blvd. Drive east to Franklin Blvd and turn left. Go past the stoplight at Bighorn Blvd and turn left at the next block (Sims Rd-no stoplight) with poplar trees and a brick planter. Drive 0.6 mile and turn right on Laguna

Station Rd. Drive 0.5 mile and turn left at Glacier Way before reaching the guard station (If using GPS, enter Glacier Way, Elk Grove, CA 95758). Drive 0.25 mile to the Bufferlands office entrance at the end of Glacier Way. A large gate will be open and the front glass doors will be unlocked.

#### Tuesday, August 7, 7am Ancil Hoffman Park Leader: Mark Martucci, 916-833-6722 matuchbirdman@yahoo.com

Mark will be looking for nesting and fledgling birds, and maybe something unexpected will turn up. This will be a 2 to 4 hour walk. Meet Mark in the picnic parking lot across from the golf course parking lot. From California Ave in Fair Oaks take the Tarshes Drive entrance and follow it all the way to the last parking lot on your left. A SAC County Park Pass or \$5 entry fee is required for all vehicles.

#### Saturday, August 11, 8am Sierra Valley and Yuba Pass John York, 916-409-9276, 530-320-4751 johnyork157@yahoo.com

We will meet at The Fork and Horn parking lot in Sierraville, corner of Lincoln St and Main. at 8am. We will bird the valley floor and then the pass. Bring snack, lunch and liquids as we have no scheduled eating stops. This trip will take most of the day. The highlights should be the young mountain birds, woodpeckers and warblers, although the valley can turn up some great birds as well. If you want to caravan from the Denny's at Newcastle, please contact

John so he can meet you there. Please RSVP to John so we know to look for you at either rendezvous point

# Sunday, August 12, 7am Shorebirds of the Sacramento Valley and Beyond Leader: Scott Hoppe, 916-835-8471

shoppe01@surewest.net

August is a great time to view shorebirds in migration from their Arctic breeding grounds. Since ideal conditions change depending on water levels, we may visit locations in our own "backyard", or we may need to go a bit farther afield. Either way, we should find plenty of shorebird activity, and maybe find a rarity or two. If you have a spotting scope, bring it, along with water and snacks. Meet at the Park and Ride off I-80 in West Sacramento. From Sacramento, take the West Capitol Avenue, Exit #81, turn left at the light, and then left again into the Park and Ride lot.

#### Tuesday, August 14, 7am Sharp! Wright's Lake Leaders: Tim Fitzer, 916-870-5207 spskua2@comcast.net Ann Burris: 916-947-7573 burris.nellieann@gmail.com

Escape the valley heat and join Tim and Ann in searching for a variety of montane birds at this mountain lake. The high Sierra offers a wide variety of woodpeckers, finches, towhees, and other passerine birds, and it's a good trip for beginners, as well as more experienced birders. Bring plenty of water and lunch for a full day of birding.

Field Trips continued on page 4

AUGUST 2018 Page 3

#### Field Trips continued from page 3

Bring your FRS radios and be prepared for changeable weather. Meet at the south side of the Bella Bru parking lot in the Raley's shopping center in El Dorado Hills. From Hwy 50 east take Exit #30B; turn right on El Dorado Hills Blvd and go north under the freeway to the shopping center on your

#### Saturday, August 18, 6:30am Napa-Sonoma Marshes Wildlife Area Leader: Scott Hoppe, 916-835-8471 shoppe01@surewest.net

This Wildlife Area encompasses a large swath of land north of San Pablo Bay. Shorebirds and other water birds should be in abundance, and Scott is hoping that the Least Terns that have been in the area this summer are still around. The trip should end early to mid-afternoon, depending on conditions. Bring lunch and liquids, and some layers of clothing as Bay Area weather can be cool even in August. Meet at the Park and Ride off I-80 in West Sacramento. From Sacramento, take the West Capitol Avenue, Exit #81, turn left at the light, and then left again into the Park and Ride lot.

#### Sunday, August 19, 7am **Putah Creek Reserve** Leader: Mark Martucci, 916-833-6722 matuchbirdman@vahoo.com

Mark will be looking for fall migrants that often pass through this remnant riparian area. Warblers, buntings, flycatchers and orioles are often seen during this time of year. This will likely be a two to four hour trip. Meet at the Park and Ride off I-80 in West Sacramento. From Sacramento, take the West Capitol Avenue, Exit #81, turn left at the light, and then left again into the Park and Ride lot.

#### Wednesday, August 22, evening trip **Bats and Swainson's Hawks** Leader: Dan Brown, 916-704-0951 naturestoc@aol.com

Join Dan along with bat expert, JoEllen Arnold to see 60,000 Mexican Free-tailed bats emerge for their evening hunt while Swainson's Hawks and American Kestrels try their luck and skill at bat hunting! This trip is limited to 12 participants. Please contact Dan Brown for meeting time and place.

Saturday, August 25, 7am Sailor Bar Leader: Darrell Mohr, 916-225-3999 mohrdd@gmail.com

Join Darrell for a morning walk checking out the resident birds. Meet him at the boat launch parking area at the very end of the entrance road. This is a good trip for beginners. Sailor Bar is at the south end of Illinois Avenue, off Winding Way just west of Hazel. Meet at the last parking lot on your left, near the boat launch area. A Sac County Park Pass or \$5 entry fee is required for all vehicles.

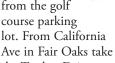
#### Sunday, August 26, 7am **Riverbend Park** Leader: Cathie LaZier, 916-502-2699 empid@earthlink.net

Meet Cathie in the first parking lot on your right just past the entrance kiosk. We'll walk through the oak woodland and down to the river looking for the resident birds of the parkway, as well as possible migrants. This is a good trip for beginners. From Folsom Blvd, between Bradshaw and Mather Field Road, take Rod Beaudry Drive north into the park. Meet in the first parking lot on your right as you enter the park. A Sac County Park Pass or \$5 entry fee is required for all vehicles.

#### Friday, August 31, 7am **Ancil Hoffman Park** Leader: Mark Sawyer, 916-968-1661 MarkSawyer3383@gmail.com

Mark will be looking for early fall migrants, as well as remaining summering birds and

residents. This will be a 2 to 4 hour walk. Meet in the picnic parking lot across from the golf course parking



the Tarshes Drive entrance and follow it all the way to the last parking lot on your left. A Sac County Park Pass or \$5 entry fee is required for all vehicles.

#### Saturday, September 1, 6:30am Alpine County/Douglas Counties Leader: Jane Taylor, 916-587-3366 1igtavlor@att.net

Plan on a series of short walks in coniferous forest, sagebrush, lakeshore and riparian habitats. We will look for a number of bird species, both resident and migrant, including passerines, woodpeckers, waterfowl and raptors. A visit to nearby Douglas County and Mud Lake usually promises waterfowl, shorebirds, and birds of prey. Please bring

your FRS radios and lunch and liquids, planning for a mid-afternoon wrap-up. Meet at the south side of the Bella Bru parking lot in the Raley's shopping center in El Dorado Hills. From Hwy 50 east take Exit #30B; turn right on El Dorado Hills Blvd and go north under the freeway to the shopping center on your right.

#### Sunday, September 2, 7am **Local Fall Migration Wild Card** Leader: Scott Hoppe, 916-835-8471 shoppe01@surewest.net

Join Scott for this exciting local trip seeking fall migrants. But, there is a twist. The locations will be unknown until you arrive at the meeting place. Scott will be checking conditions and posts to see where activity has been best. The trip could include some riparian areas for passerines and some wetlands for water birds. Meet at the Park and Ride off I-80 in West Sacramento, From Sacramento, take the West Capitol Avenue, Exit #81, turn left at the light, and then left again into the Park and Ride lot.

#### Thursday, September 6, 7:30am Yolo Bypass Wildlife Area Leader: Maureen Geiger 916-281-6652 mkgeiger@comcast.net

Join Maureen for a morning drive around this diverse area just a few minutes from downtown Sacramento. A good variety of

species is possible this time of year; shorebird numbers will depend on the amount of water available. Spotting scopes and FRS radios are useful. From Sacramento on I-80 west, take the first exit at the west end of the

32A, Exit #78. Turn right at the

California Quail Kirsten Munson Yolo Causeway, East Chiles/Rd, stop sign, go under the freeway, make a left up onto the levee; then drop down into the Wildlife Area. The trip begins at the first parking lot, Lot A, on your left. This trip will end before noon.

#### Saturday, September 8, 6:30am **Point Reves** Leader: Chris Conard, 916-203-1610 conardc@gmail.com

Birding Point Reyes can be very productive this time of year, for both regular migrants and more uncommon birds. Chris is an expert birder who can sort out that confusing fall warbler. Be prepared for several miles of walking. Bring lunch and liquids for a full day of birding. Meet at the Park

Page 4 **AUGUST 2018**  and Ride off I-80 in West Sacramento. From Sacramento, take the West Capitol Avenue, Exit #81, turn left at the light, and then left again into the Park and Ride lot.

#### Sunday, September 9, 8am Sacramento Bar Leader: Paul Cordero pkcordero@gmail.com

On this morning walk along the American River, you will see, and hear, a nice variety of resident birds and maybe a few early migrants. Paul will focus on finding and identifying birds by ear. This is a great trip for beginning and more experienced birders. From Highway 50, drive north on Sunrise Blvd; turn left on Fair Oaks Blvd, and take the first left on Pennsylvania and follow it into the park. A Sac County Park Pass or \$5 entry fee is required for all vehicles.

#### Family Friendly Trip/Beginning Birders Sunday, September 9, 9am Point Reyes Leaders: Sandra Steurer 916-580-8398, sasteurer@yahoo.com Wendy Money, 916-205-3194 wendydougm@msn.com

Sandra and Wendy will steer you in the direction of birds and beaches on this full day trip. We will drive to Point Reyes via Hwy 37-it is very birdy through the salt marshes, so keep those binoculars handy to watch for ducks and waders. In the Point Reves National Seashore area, beginning at the visitor's center, we will learn about this area-its flora, fauna, geology and human impact, then take a short hike nearby looking for wrens, Chestnut-backed Chickadees and other coastal forest birds and reptiles. After working up an appetite we will head to the beach for lunch and some shoreline birding. We might even have time to make a sandcastle! As we drive we will search for grazing Tule Elk herds and Barn Owls who often make themselves obvious near the historic farmyards. Meet the leaders at the Park and Ride off of I-80 at Mace Blvd in Davis. From Sacramento, take the Mace Blvd exit #75, turn right onto Mace Blvd, and right again into the Park and Ride, near Ikeda's Market. The leaders will have scopes to zoom in on those shorebirds and binoculars and FSR radios to loan. Birders bring sack lunches, snacks, water, sunscreen, hats, shoes suitable for hiking in sand, and dress in layers. We will conclude late in the afternoon and folks are on their own to stay in the area for dinner, or head on back to the Mace Blvd Park and Ride. Please RSVP to Wendy for details.

## BUFFERLANDS EVENTS OPEN TO THE PUBLIC

#### TWILIGHT ON THE BUFFERLANDS Wednesday, August 15, 6:30pm-9pm

Don't miss this unique opportunity to explore some of the Great Central Valley habitats at dusk on the Bufferlands. During



River Otter Linda Pittman

the tour, participants may have a chance to see beavers, river otters, muskrats, raccoons, owls and more.

Please wear appropriate clothing for walking on trails and bring water and binoculars, if you have a pair. Please contact Roger Jones at (916) 875-9174 or email Twilight on the Bufferlands to confirm your reservation and meeting location. Please note, we can only take reservations the week preceding the event.

Our last Twilight event will be on Thursday, September 20.

**No Pets, Please!** For all Bufferlands events, we respectfully request that you please leave your dogs and other pets at home.

# MAKE YOUR VOICE HEARD SAS ACTION ALERTS

With many drastic changes on the horizon for our country's natural resources and wildlife, many organizations are hoping you will take the opportunity to make your voice heard by legislators who put some of these changes in place. While we are besieged daily by unwanted emails if you would like to receive timely email notification of birding, conservation and other issues that effect wildlife, both locally and nationally, send an email to: webmaster@sacramentoaudubon.org containing your name and email address with "SAS Action Alert List" as the subject.

Most Alerts have a short action period which seems to be the norm. This is an opportunity for you to do your part to affect change in the wildlife conservation arena. (Alerts are gleaned from various sources and information is provided for your consideration and possible action).

#### **SAS NEW MEMBERS**

Welcome these new members:

Kim Derby David Jones

## THANK YOU FOR YOUR GENEROUS DONATIONS!

Terry Dozier, Maureen K Geiger, Timothy and Angela Jackson, David Jones, June A Ritzman, and Robin B Thompson made donations to the **General Fund**.

Yoshino Hatanaka, Timothy and Angela Jackson, Peggy Jenkins, and Bruce and Peggy Kennedy made donations to the **Conservation and Education Fund**.

Winifred Detwiler, Christine Hansen, Timothy and Angela Jackson, Linda Melching, Christie Vallance, and Richard and Salli Warinner made donations to **Bobelaine.** 

Thank you for your continued support of Sacramento Audubon and its work in the community. Donations to the Bobelaine Sanctuary are encouraged to help defray the cost of continuing restoration after last winter's flooding.



#### SEE THE LATEST SAS ACTION ON FACEBOOK

facebook.com/ SacramentoAudubon

Findings continued from page 2

Siskin and Evening Grosbeak. Other usual birds included Golden Eagle, Common Nighthawk and Common Poorwill, Black-billed Magpie, Sage Thrasher, Western Tanager, and Yellow-headed Blackbird. We also saw Vaux's Swift. The group tally this year was 99 species; the first time in memory that we didn't reach triple digits. NOTE: On Friday, June 15, Subhash and Vineeta Chand spotted a young wolf at Lake Davis, near Portola, Plumas Co. This animal closely resembled the one pictured in the Sac Bee a couple of days earlier, and is likely the same wolf."

Cathie LaZier

AUGUST 2018 Page 5

Sacramento Audubon Society PO Box 160694 Sacramento, CA 95816

Nonprofit Org. US Postage PAID Permit #1827 Sacramento, CA

#### Address Correction Requested

Dated Material: Please Expedite Delivery

#### Sacramento Audubon Society



### Monterey Bay Pelagic Trip continued from page 1

# ATTEND THE NEXT SACRAMENTO AUDUBON PROGRAM

Thursday, September 20, 2018
Susan Maxwell Skinner:

Nature–Alive on the American River
At the Effie Yeaw Nature Center, 7pm



#### Monterey Bay Pelagic Trip Reservation Form

Sunday, October 7, 2018 Registration deadline: September 15, 2018 Tour departs from Harbor Drive, Sausalito. Trip price: \$105 per person

Name	
Telephone	Cell Phone
Address (with zip)	
Email (for confirmation)	

\_\_\_\_\_ Total Payment \$

Return this form and your check made out to **Sacramento Audubon** to: Linda Pittman, 9849 Alta Mesa Rd, Wilton, CA 95693

Page 6 AUGUST 2018

Number of people